Mobile 3D Reconstruction

"Turn your smartphone into an interactive 3D scanner!"



Dr. Olivier Saurer saurero@astrivis.com



Innovative ETH spin-off based in Zurich

Developing software solutions for mobile 3D scanning

Company founded in March 2016

Over 10 years of experience in 3D Computer Vision

ASTRIVIS








Why a Mobile 3D Scanning Solution?

- It's an easy and efficient way to acquire 3D
- No need for expensive hardware
- No dedicated scan operator required
- Democratizing 3D scanning

Construction / Inspection



Construction

- Renovation planning / visualization
- Extract measurements after the fact
- Current state vs. planned state (BIM)

Inspection

- Degradation monitoring
- 3D Documentation

Health Care



Point Cloud

Colored Point Cloud





Insoles

Treatment

Planning

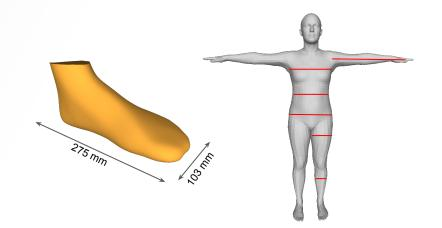
- Preview outcome of medical therapy
- Monitoring of healing process

Custom Orthotics

- Custom medical insoles
- Custom medical stockings

eCommerce





3D Visualization of Products Digital Twin

- Enhanced customer experience (3D/AR/VR)
- Online inspection of second hand products

- Provide correctly sized product
- Reduce return rates

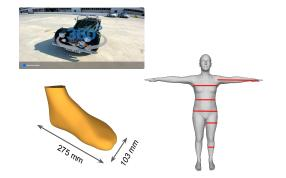
Industries



Construction / Inspection



Health-care



eCommerce



3D Printing



Digital Assets (AR / VR / Gaming)

Scan with your Phone

Our software stack turns any Smartphone into a 3D Scanner

The solution is:

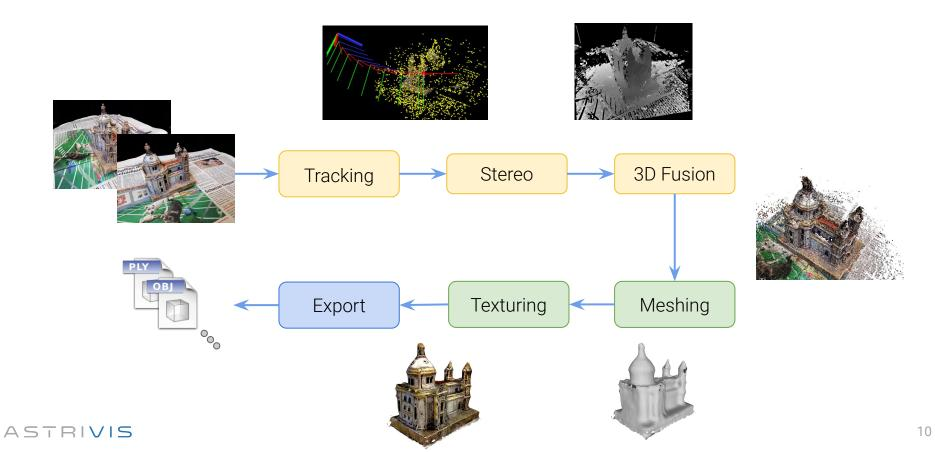
- 100% Mobile
- 100% Software
- Real-time
- Hardware agnostic (iOS, Android, Windows, Mac, Linux)



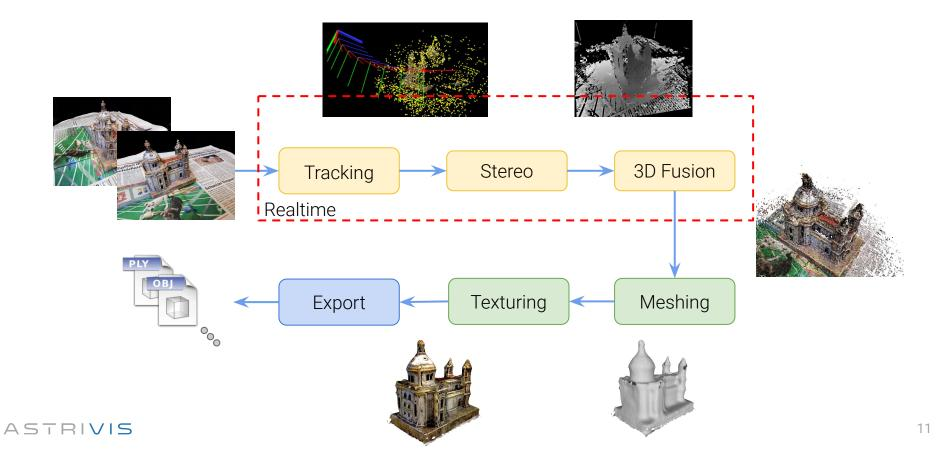




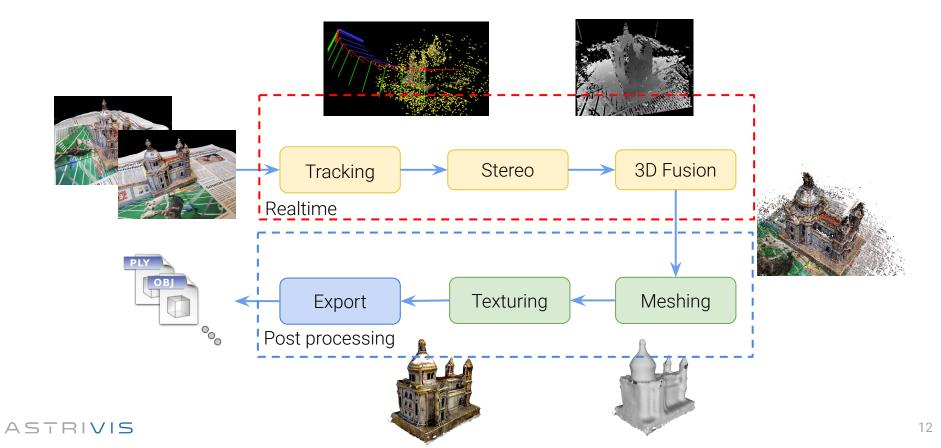
Mobile Photogrammetry



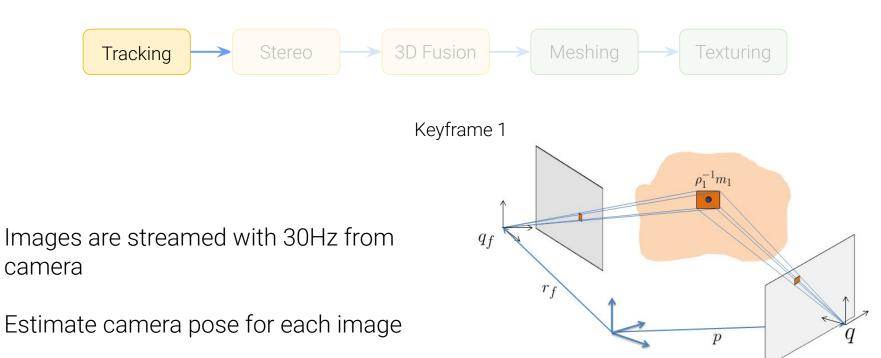
Mobile Photogrammetry



Mobile Photogrammetry



Pipeline: 6DoF Tracking



Automatically select Keyframes for Stereo

Pipeline: Stereo




Find pixel correspondences between keyframes

MVMR Stereo (temporal) (Multi-View-Multi-Resolution)

Depthmap regularization

ASTRIVIS

Processing: 2 Hz / depthmap



Pipeline: Fusion



Fuse depthmaps into one Point-Cloud

Each point is represented by Position, Normal and Color

Spatially unbound reconstruction

Confidence-based 3D Point-Cloud Fusion



Confidence (Quality)


Pipeline: Meshing



Convert point-cloud into a mesh

Implicit surface reconstruction

Fill holes & cleanup mesh



Point Cloud

Mesh


Pipeline: Texturing



Project all images onto the mesh to create the final model

Seam blending

Global light correction








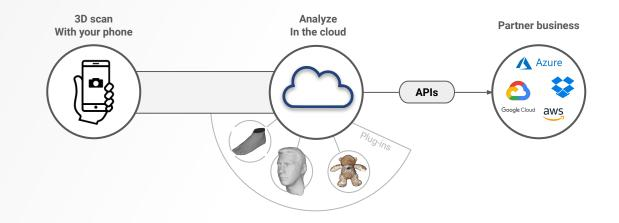
Textured Mesh

Photogrammetry at all Scales



Astrivis' Solution

We provide a unified ecosystem for scanning and data analysis.





Thank you!

